AGENDA

COUNTY SERVICES COMMITTEE

111 S. Michigan Ave., Room 200, Saginaw MI 48602

Wednesday, June 4, 2025 - 4:00 p.m.

Members: Michael Webster – Chair, Dennis Harris – Vice-Chair, John Kaczynski, Gerald Little, Jack Tany

Others: Administrator, Finance Director, Civil Counsel, Board Staff, Media

- I. Call to order
- II. Welcome
- III. Correction/Approval of Minutes (May 7, 2025 Attached)
- IV. Public Comment (Speakers limited to 3 minutes)
- V. Agenda

1. Brian Wendling, Public Works Commissioner, re:

- **6-17-6** Submitting for approval a Resolution authorizing the Public Works Commissioner to certify and sign all related grant documents with the MEDC for CDBG-Disaster Recovery funding required to carry out and complete the SCPWC/Proposed Flood Protection Zone project (*Resolution 2025*)
- **6-17-7** Submitting for approval a Resolution pledging full faith and credit of the County for the Cheboyganing Creek Drain Project (Resolution 2025 _)

2. Thomas Raymond, Village Manager, Village of Reese, re:

- 6-17-8 Submitting a Petition, Resolution, and Request for Public Hearing on the annexation of property from Township of Blumfield to Village of Reese, owners Trevor and Abbey Gruber, for the purpose of connecting to the sewer system, 1660 S. Reese Rd., Reese, Michigan, 48457, Parcel #06-12-6-12-1004-00 3 (Resolution 2025)
- 6-17-9 Submitting a Petition, Resolution, and Request for Public Hearing on the annexation of property from Township of Blumfield to Village of Reese, owner Kelly Bull, for the purpose of connecting to the sewer system, 2032 S. Reese Rd., Reese, Michigan, 48457, Parcel #06-12-6-13-1017-000 (Resolution 2025 _)
- 6-17-10 Submitting a Petition, Resolution, and Request for Public Hearing on the annexation of property from Township of Blumfield to Village of Reese, owner Janelle Hudson, for the purpose of connecting to the sewer system, 2038 S. Reese Rd., Reese, Michigan, 48457, Parcel #06-12-6-13-1028-000 (Resolution 2025 _)
- 6-17-11 Submitting a Petition, Resolution, and Request for Public Hearing on the annexation of property from Township of Blumfield to Village of Reese, owner Louise Hunt, for the purpose of connecting to the sewer system, 2070 S. Reese Rd., Reese, Michigan, 48457, Parcel #06-12-6-13-1034-000 (Resolution 2025 _)

3. INFORMATIONAL COMMUNICATIONS (To be Received & Filed in Committee)

- 6-17-12 MAPLE GROVE TOWNSHIP providing notification that it has prepared a draft update to its Master Plan pursuant to Public Act 33 of 2008, Michigan Planning Enabling Act, with a Public Hearing scheduled for Wed., August 13, 2025
- 6-17-13 VILLAGE OF BIRCH RUN DDA providing in accordance with Public Act 57 of 2018, the Birch Run Downtown Development Authority (DDA) will be having an information meeting during its regular DDA meeting on June 19, 2025 at 7:30 a.m.
- 4. Any other matters to come before the committee
- VI. Miscellaneous
- VII. Adjournment

MINUTES

DRAFT

COUNTY SERVICES COMMITTEE

111 S. Michigan Ave., Room 200, Saginaw MI 48602

Wednesday, May 7, 2025 - 4:00 p.m.

Present: Michael Webster – Chair, Dennis Harris – Vice-Chair, Gerald Little, Jack Tany

Absent: John Kaczynski

Others: Mary Catherine Hannah, Koren Thurston, Dave Gilbert, Brian Wendling, Lacey Ziola,

Dan Armentrout, Katharine Tessin, Brian Keenan-Lechel, Steve Hensley, Tom Miller Jr.,

Jaime Ceja, Suzy Koepplinger and Catherine Hicks

I. Call to order---Chair Webster at 4:00 p.m.

II. Welcome

III. Correction/Approval of Minutes (April 2, 2025)

- Moved by Tany, seconded by Harris, to approve. Motion carried.
- IV. Public Comment (Speakers limited to 3 minutes)
- V. Agenda

1. **Brian Wendling, Public Works Director**, re:

- **5-20-1** Submitted for approval a Resolution pledging full faith and credit of the county for the Marsh Creek #2 Drain Drainage District of bonds in the aggregate principal amount of not to exceed \$1,520,000
- Moved by Little, seconded by Harris, to approve. Motion carried. (Res. 2025 4)
- 2. <u>Lacey Ziola, Director of Finance & Benefits, and Dan Armentrout, Director of Engineering/</u>
 <u>Deputy Managing Director, Saginaw County Road Commission</u>, re:
 - 5-20-2 Submitted the SCRC 2024 Annual Report (On file in Board Office)
 - Discussion was held regarding: \$10m in expenses for the new salt barns; round-about at Curtis Rd. & Dixie Hwy.; How more funding is needed for road commissions, waiting for a bill to go through; and how more can be accomplished at the local level with the millage
 - Moved by Harris, seconded by Tany, to receive and file. Motion carried. (Receive & File)
- 3. Brian Keenan-Lechel, Parks and Recreation Director, re:
 - 5-20-3 Requested approval of the Saginaw County Parks and Recreation Commission Rules, as amended, including opting in to allow class 1-3 electronic bicycles on Saginaw County Parks and Recreation Commission properties
 - Discussion was held regarding the ability of Parks & Rec to add project costs onto the Road Commission bids for paving, saving between 20% 30%; use of e-bikes has quadrupled from 2018 present. Ch. 9 has been added to the Rules in accordance with State of Michigan guidelines; additional discussion regarding safety, enforcement of rules, signage.
 - Moved by Tany, seconded by Little, to approve. Motion carried. (Board Report)

4. <u>Tom Miller Jr., President & CEO and Steve Hensley, Community and Economic Development Director, Saginaw Future</u>, re:

- Submitted its first and second quarter reports Oct. 1, 2024 Dec. 31, 2024 (Q1) and Jan. 1, 2025 Mar. 31, 2025 (Q2) and requested a disbursement totaling \$127,111.94 in performance-based funding pursuant to the Fourth Amendment of the Saginaw County and Saginaw Future Inc. Services Agreement
- Discussion was held regarding the SFI strategic planning session; jobs and investment; talent most important; Corning 1,200 jobs with solar component manufacturing facility; Need to address housing, childcare and transportation; Michigan does not have a good supply of industrial sites for development; Great Lakes Tech Park; correlation b/w taxes and investment of \$1 billion being invested
- Moved by Tany, seconded by Little, to approve. Motion carried. (Board Report)
- 5. Any other matters to come before the committee---**None**
- VI. Miscellaneous---None
- VII. Adjournment
 - Moved by Harris, seconded by Little, to adjourn. Motion carried; time being 5:04 p.m.

Respectfully submitted,
Michael A. Webster, Committee Chair
Suzy Koepplinger, Committee Clerk

COUNTY OF SAGINAW

BRIAN J. WENDLING PUBLIC WORKS COMMISSIONER

Governmental Center
111 S. Michigan Avenue
Saginaw, Michigan 48602-2086
Phone 989-790-5258 • FAX 989-790-5259



May 27, 2025

6-17-6

MAY 27 '25 PM2:05

Honorable Chairman Jack Tany Saginaw County Board of Commissioners 111 South Michigan Avenue Saginaw, MI 48602

Dear Chairman Tany,

Please allow this letter to serve as request to meet with the County Services Committee at its June 4, 2025, meeting regarding the following matter:

 Resolution authorizing the Public Works Commissioner to sign a grant contract with the MEDC and any additional documents required to carry out and complete the grant and project.

I will be in attendance on June 4th to answer any questions you or the committee may have.

Respectfully,

Brian J. Wendling

Public Works Commissioner

Brian J. Wendl

SAGINAW COUNTY RESOLUTION 2025 - _



AUTHORIZING RESOLUTION

Christopher S. Boyd, Jack B. Tany, Lisa R. Coney, Denny M. Harris, John L. Kaczynski, Gerald D. Little, Sheldon Matthews, Mark S. Piotrowski, Tracey L. Slodowski, Richard A. Spitzer and Michael A. Webster

At a regular meeting of the Board of Commissioners of the County of Saginaw, Michigan, held on June 17, 2025.

PRESENT:
ABSENT:
The following resolution was offered by Commissioner and seconded by Commissioner:
WHEREAS, the Michigan Strategic Fund has invited Units of General Local Government to apply for its Community Development Block Grant Disaster Recovery (CDBG-DR) Funding Round; and
WHEREAS, the Saginaw County Public Works Commissioner (SCPWC) has applied for \$4,975,100 in CDBG-DR funds to construct new dikes along with enhancement of existing flood control dikes to provide a resilient flood protection zone from Saginaw River flood waters. Storm water detention will be created just south of Wickes Park Drive. Flood control structure to include flap gates and stormwater pump station; and
WHEREAS, the application has been approved with a Letter of Interest dated May 30, 2024; and
WHEREAS, the SCPWC commits local funds from the SCPWC in the amount of \$775,797; and
WHEREAS , the proposed project is consistent with the local Community Development Plan as described in the Application; and
WHEREAS, the proposed project will benefit all residents of the project area and 68.3 percent of the residents of the (SCPWC/Proposed Flood Protection Zone) are low and moderate income persons as

WHEREAS, local funds and any other funds to be invested in the project have not been obligated/incurred and will not be obligated/incurred prior to a formal grant award, completion of the environmental review procedures and a formal written authorization to obligate/incur costs from the Michigan Economic Development Corporation.

determined by HUD Low to Moderate Income Summary Data; and

NOW, THEREFORE, BE IT RESOLVED that the Saginaw County Board of Commissioners hereby designates the Saginaw Public Works Commissioner as the Environmental Review Certifying Officer, the person authorized to certify the Michigan CDBG-DR Application, the person authorized to sign the Grant Agreement and payment requests, and the person authorized to execute any additional documents required to carry out and complete the grant.

Yeas:	
Nays:	
Absent:	
STATE OF MICHIGAN)
) SS
COUNTY OF SAGINAW)

I, the undersigned, the duly qualified County Clerk of the Board of Commissioners of the County of Saginaw, State of Michigan, do hereby certify that the foregoing is a true and complete copy of proceedings taken at a regular meeting of the Board of Commissioners of said County, held on the 17th day of June, 2025. Public notice of said meeting was given pursuant to and in compliance with Act No. 267, Public Acts of 1976, as amended.

IN WITNESS WHEREOF, I have hereunto affixed my official signature on this 17th day of June, 2025.

Vanessa Guerra, County Clerk County of Saginaw

COUNTY OF SAGINAW



BRIAN J. WENDLING PUBLIC WORKS COMMISSIONER

Governmental Center
111 S. Michigan Avenue
Saginaw, Michigan 48602-2086
Phone 989-790-5258 • FAX 989-790-5259



SAGINAW COUNTY BOC MAY 28'25 PM3:56

6-17-7

May 28, 2025

Honorable Chairman Tany Saginaw County Board of Commissioners 111 South Michigan Avenue Saginaw, MI 48602

Dear Chairman Tany,

Please allow this letter to serve as request to meet with the County Services Committee at its June 4, 2025, meeting regarding the following matter:

• Resolution pledging full faith and credit of the County for the Cheboyganing Creek Drain project.

I will be in attendance on June 4th to answer any questions you or the committee may have.

Respectfully,

Brian J. Wendling

Public Works Commissioner

SAGINAW COUNTY RESOLUTION 2025 - _



RESOLUTION RE: Cheboyganing Creek Intercounty Drain Bonds, Series 2025

Christopher S. Boyd, Jack B. Tany, Lisa R. Coney, Denny M. Harris, John L. Kaczynski, Gerald D. Little, Sheldon Matthews, Mark S. Piotrowski, Tracey L. Slodowski, Richard A. Spitzer and Michael A. Webster

At a regular meeting of the Board of Commissioners of the County of Saginaw held on

June 17, 2025.

PRESENT:

ABSENT:

The following resolution was offered by ______ and seconded by ______:

WHEREAS, proceedings have been taken by the Drainage Board for the Cheboyganing

Creek Intercounty Drain for improvements to the Cheboyganing Creek Intercounty Drain (the "Project") pursuant to a petition filed with the Saginaw County Public Works Commissioner under the provisions of Chapter 8 of the Drain Code of 1956, as amended (the "Drain Code"); and WHEREAS, in order to defray the cost of the Project, the Drainage Board has authorized

WHEREAS, the Computation of Cost for the Project sets forth an estimated cost of \$______, to be allocated among the County of Saginaw, the County of Tuscola and the County of Bay as hereinafter provided; and

WHEREAS, 71.38% of the cost of the Project has been apportioned by the Drainage Board to the County of Saginaw, 24.36% of the cost of the Project has been apportioned by the Drainage Board to the County of Tuscola and 4.26% of the cost of the Project has been apportioned by the Drainage Board to the County of Bay; and

WHEREAS, the Drainage Board deems it advisable and necessary to obtain from this Board a resolution consenting to the pledge of the limited tax full faith and credit of the County of Saginaw on the Bonds to the extent of special assessments assessed against property and public corporations in the County of Saginaw; and

WHEREAS, the Project is necessary to protect and preserve the public health and it is in the best interest of the County of Saginaw that the Bonds be sold.

NOW, THEREFORE, BE IT RESOLVED BY THE BOARD OF COMMISSIONERS OF THE COUNTY OF SAGINAW:

1. Pursuant to the authorization provided in Sections 132 and 276 of the Drain Code, the Saginaw County Board of Commissioners, by a majority vote of its members elect, does hereby irrevocably pledge the limited tax full faith and credit of the County of Saginaw for the prompt payment of the principal of and interest on the Bonds to the extent of special assessments against property and public corporations in the County of Saginaw, and does agree that in the event that property owners or public corporations in the County of Saginaw shall fail or neglect to account to the Saginaw County Treasurer for the amount of any such special assessment installment and interest (in anticipation of which the Bonds are issued) when due, then the amount thereof shall be immediately advanced from County of Saginaw funds, and the Saginaw County Treasurer is directed to immediately make such advancement to the extent necessary. The ability of the County of Saginaw to levy taxes to pay its share of the principal of and interest on the Bonds shall be subject to constitutional and statutory limitations on the taxing power of the County.

- 2. In the event that, pursuant to said pledge of full faith and credit, the County of Saginaw advances out of County funds, any part of the principal of and interest due on the Bonds, it shall be the duty of the Saginaw County Treasurer, for and on behalf of the County of Saginaw, to take all actions and proceedings and pursue all remedies permitted or authorized by law for the reimbursement of such sums so paid.
- 3. The Saginaw County Treasurer is hereby authorized, if necessary, to execute a certificate of the County of Saginaw to comply with the continuing disclosure undertaking of the County of Saginaw with respect to the Bonds pursuant to paragraph (b)(5) of SEC Rule 15c2-12 issued under the Securities Exchange Act of 1934, as amended, and amendments to such certificate from time to time in accordance with the terms of such certificate (the certificate and any amendments thereto are collectively referred to herein as the "Continuing Disclosure Certificate"). The County of Saginaw hereby covenants and agrees that it will comply with and carry out all of the provisions of the Continuing Disclosure Certificate, to do all other things necessary for compliance with Rule 15c2-12 issued under the Securities Exchange Act of 1934, as amended, and to do all other things that are necessary to effectuate the sale and delivery of the Bonds.
- 4. This resolution shall become effective only if the Boards of Commissioners of the Counties of Tuscola and Bay each adopt a resolution substantially in the form of this resolution that pledges the limited tax full faith and credit of, respectively, the County of Tuscola and the County of Bay to the payment of the principal of and interest on the Bonds when due to the extent of the respective county's apportioned share of the cost of the Project.
- 5. All resolutions and part of resolutions, insofar as the same may be in conflict with the provisions of this resolution, are hereby rescinded.

ADOPTED:	Yeas:
	Nays:

STATE OF MICHIGAN)
) SS
COUNTY OF SAGINAW)

I, the undersigned, the duly qualified and acting County Clerk of the County of Saginaw, do hereby certify that the foregoing is a true and complete copy of a resolution adopted by a majority vote of the members elect of the Saginaw County Board of Commissioners at a regular meeting of said Board of Commissioners held on June 17, 2025 the original of which is on file in my office.

I further certify that notice of the meeting was given in accordance with the Open Meetings Act.

Vanessa Guerra, County Clerk County of Saginaw

Troy 90174-5 2605028v1



May 1, 2025

The Honorable Jack Tany Chairman Saginaw County Board of Commissioners Room 200 111 South, Michigan Saginaw, Michigan 48602 6-17-8

SAGINAW COUNTY BOC MAY 2'25 AN11:24

Dear Mr. Tany

Enclosed is a petition from the Reese Village Council to the Board of Commissioners, Saginaw County for the annexation of property owned by Treaver Gruber, located in Blumfield Township, Saginaw County, Michigan; subject to existing highway rights and easements of record.

Please insert this petition on the agenda for this 17th. day of June, 2025 meeting of the Board of Commissioners.

Also, please advise should additional information be required.

Thank you,

Thomas Raymond Village Manager

PETITION Village of Reese

The Village Council of the Village of Reese, Tuscola County, Michigan having theretofore adopted a resolution determining the desirability of annexing to the Village of Reese, Tuscola County, Michigan, all of the following described lands located in the Township of Blumfield to wit:

Property # 06-12-6-12-1004- 003, Legal description, A parcel of land situated in the Southeast ¼ of the Northeast ¼ of Section 12, Town 12 North, Range 6 East, Blumfield Township, Saginaw County Michigan described as: Beginning at a point on the East line of Section 12 that is North 00 degrees 13'46"West, 304.25 feet from the East ¼ corner; thence South 89 degrees 58'58" West, 344.81 feet; thence North 00 degrees 13'46"West, 160 feet parallel with the East section line; thence North 89 degrees 58'58" East 344.81 feet to the East section line; thence South 00 degrees 13'46" East, 160 feet along the East section line to the point of beginning. Containing 1.27 acres and subject to the right-of-way for North Reese Road over the East 33 feet thereof.

Pursuant to Section 6, Chapter 14, Act 3 of 1895 of the Public Acts of the State of Michigan (MCL 74.6; MSA 5.1470) does hereby petition the Honorable Board of Commissioners, Saginaw County, Michigan, to order the said annexation in accordance with said resolution and this petition. A copy of said resolution is hereby attached and made a part hereof.

The reasons for the annexation are fully set forth in the said resolution of the Village Council of the Village of Reese, Tuscola County, Michigan, attached hereto; said annexation is considered to be in the best interests of the Village residents.

Petitioner therefore prays that the Board of Commissioners set a date for the hearing of the petition and that on the date of the hearing of said petition, said Board of Commissioners order and determine that said annexation, proposed herein, be approved and that the lands above described be annexed and thereafter be incorporated within the corporate limits of said Village of Reese, Tuscola County, Michigan.

Signed at Reese, Michigan this 30 Th day of Afril 2025.

VILLAGE COUNCIL OF THE VILLAGE OF REESE

Village Clerk

Village Clerk

NOTICE OF HEARING OF THE PETITION OF THE VILLAGE OF REESE TO ANNEX CERTAIN TERRIOTRY TO THE VILLAGE OF REESE

TO WHOM IT MAY CONCERN:

NOTICE IS HEREBY GIVEN that the Village Council of the Village of Reese, Tuscola County, Michigan, has petitioned the Blumfield Township Board to annex to the Village of Reese, Tuscola County, Michigan the following described lands located in the Township of Blumfield, Saginaw County, Michigan:

Property # 06-12-6-12-1004-.003, Legal description, A parcel of land situated in the Southeast ¼ of the Northeast ¼ of Section 12, Town 12 North, Range 6 East, Blumfield Township, Saginaw County Michigan described as: Beginning at a point on the East line of Section 12 that is North 00 degrees 13'46"West, 304.25 feet from the East ¼ corner; thence South 89 degrees 58'58" West, 344.81 feet; thence North 00 degrees 13'46"West, 160 feet parallel with the East section line; thence North 89 degrees 58'58" East 344.81 feet to the East section line; thence South 00 degrees 13'46" East, 160 feet along the East section line to the point of beginning. Containing 1.27 acres and subject to the right-of-way for North Reese Road over the East 33 feet thereof.

This notice shall be posted in said Village of Reese in the manner prescribed by law.

The hearing on said petition will be a public hearing and all persons for or against said proposed annexation may be heard. The hearing will be held in the Saginaw County Commissioners Room 200 in the Courthouse, in the City of Saginaw, 111 South Michigan on the 17th day of June 2025 during the course of the regularly scheduled Commissioners' meeting for the County of Saginaw

Dated: 30^{46} day of 46^{11} , 2025

Thomas Raymond Village Manager Village of Reese

Tuscola, County

RESOLUTION AND ORDER APPROVING ENLARGEMENT OF BOUNDARIES OF THE VILLAGE OF REESE, TUSCOLA COUNTY, MICHIGAN

WHEREAS, the Board of Commissioners of Saginaw County, Michigan, at a regular meeting held this day of, 20, has duly considered a
1. Petition submitted by the Village of Reese to enlarge the Village boundaries to include the following described premises: Property # 06-12-6-12-1004- 003, Legal description, A parcel of land situated in the Southeast ¼ of the Northeast ¼ of Section 12, Town 12 North, Range 6 East, Blumfield Township, Saginaw County Michigan described as: Beginning at a point on the East line of Section 12 that is North 00 degrees 13'46"West, 304.25 feet from the East ¼ corner; thence South 89 degrees 58'58" West, 344.81 feet; thence North 00 degrees 13'46"West, 160 feet parallel with the East section line; thence North 89 degrees 58'58" East 344.81 feet to the East section line; thence South 00 degrees 13'46" East, 160 feet along the East section line to the point of beginning. Containing 1.27 acres and subject to the right-of-way for North Reese Road over the East 33 feet thereof.
AND WHEREAS, Notice of Presentation of said Petition to the Saginaw County Board of Commissioners was duly posted, and proof thereof submitted for a hearing to be held on September 10, 2002, and notice thereof duly posted at the Commissioners, Room 200 in the City of Saginaw located at 111 South Michigan, and an opportunity for public hearing thereon was held thisday of, 20
NOW, THEREFORE, BE IT RESOLVED AND ORDERED by the Board of Commissioners of Saginaw County, Michigan, that the Petition of the Village of Reese to enlarge the Village boundaries by including the above-described premises therein is hereby approved and granted, and that the premises described in said petition shall henceforth be included within the corporate limits of the Village of Reese, and further that the County Clerk is hereby directed to enter a copy of this order upon the Board of Commissioners' records and to transmit a certified copy thereof to the Secretary of State and to the Village Clerk of Reese.
On motion of, the above and foregoing Resolution and Order was adopted by the following roll call:
Those voting "Yes "were:
Chairman of the Saginaw County Board of Commissioners
2 1 1 2 1 2

Word Dos Sent Seperatly unti all y Revolutions 1R1

	/ that the above is a true copy of the Resolution adopted ers of Saginaw County at a regular meeting held this	by the
day of	20 at Saginaw, Michigan.	
<u> </u>		
	Clerk of the Saginaw County	
	Board of Commissioners	

Resolution # 25-26-01

Village of Reese

Whereas, it is to the mutual advantage and benefit of the people in the Village of Reese to promote expansion of residential housing in the Village.

And. Whereas the existing land located on property ID# 06-12-6-12-1004-003 First 160 feet south of 1660 S Reese RD. Reese lying outside the Village limits located in Blumfield Township, Saginaw County

Now, Therefore, Be it Resolved by the Village Council of the Village of Reese at a regular meeting as follows:

- 1. That the Village Council of the Village of Reese, Tuscola County, Michigan Petitions the Board of Commissioners of the County of Saginaw to annex to the Village of Reese the following described land: Property # 06-12-6-12-1004-0003, Legal description, A parcel of land situated in the Southeast ¼ of the Northeast ¼ of Section 12, Town 12 North, Range 6 East, Blumfield Township, Saginaw County Michigan described as: Beginning at a point on the East line of Section 12 that is North 00 degrees 13'46"West, 304.25 feet from the East ¼ corner; thence South 89 degrees 58'58" West, 344.81 feet; thence North 00 degrees 13'46"West, 160 feet parallel with the East section line; thence North 89 degrees 58'58" East 344.81 feet to the East section line; thence South 00 degrees 13'46" East, 160 feet along the East section line to the point of beginning. Containing 1.27 acres and subject to the right-of-way for North Reese Road over the East 33 feet thereof.
- 2. That the President and Clerk of the Village of Reese are authorized to sign a petition directed to the Board of Commissioners of Saginaw County and to attach a copy of this resolution to the petition, said petition requesting that the Board of Commissioners hold a hearing and take action on the petition as prayed for in the petition.

Moved by Tafoya	
•	
Seconded by Boury	
Yeas 6	
Nays	

I hereby certify that the above is a true copy of the resolution passed at a meeting of the Village Council of the Village of Reese held in the Village of Reese, Tuscola County, Michigan April 14, 2025.

Country Olegus date 4-14, 20, 25

I am requesting to annex to the village of Reese sewer. My wife and I are building a house south of 1660 S Reese Rd. The property is 1.25 acres and is 160 feet along Reese Rd. My name is Trevor Gruber (989) 890-5787 and my wife's name is Abbey Gruber (989) 295-9523. I also attached the survey.

) revoz de 4-8-2025

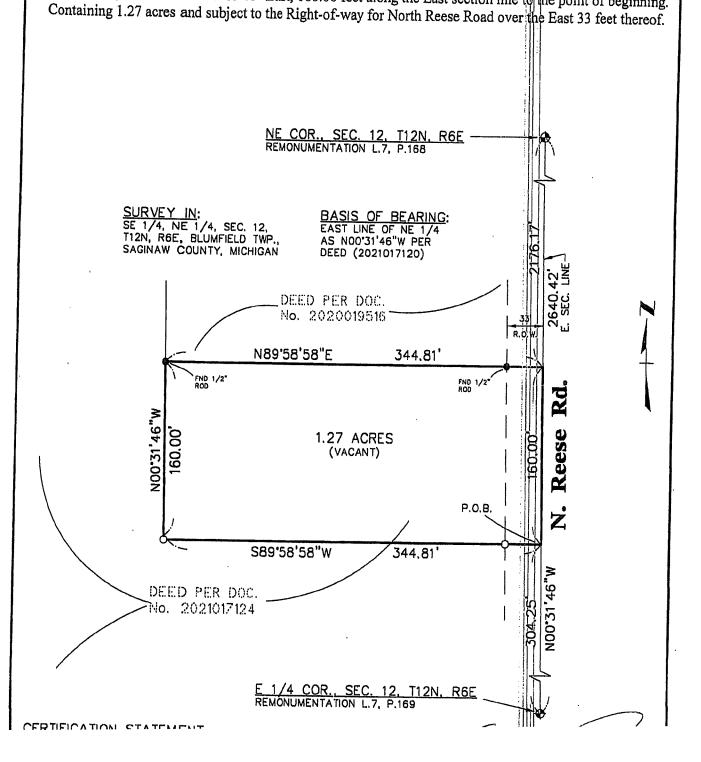
CERTIFICATE OF SURVEY

LEGAL DESCRIPTION:

A parcel of land situated in the Southeast 1/4 of the

Northeast 1/4 of Section 12, Town 12 North, Range 6 East, Blumfield Township, Saginaw County,
Michigan described as: Beginning at a point on the East line of Section 12 that is
North 00°13'46" West,
304.25 feet from the East 1/4 corner; thence South 89°58'58" West, 344.81 feet; thence North 00°13'46"

West, 160.00 feet parallel with the East section line; thence North 89°58'58" East,
344.81 feet to the East
section line; thence South 00°13'46" East, 160.00 feet along the East section line to the point of beginning.





New LOT being Split from Farm For New home



Saginaw News

AD#: 0010990855

State of Ohio,) ss

County of Cuyahoga)

Joe Rosa being duly sworn, deposes that he/she is principal clerk of MLive Media Group; that Saginaw News is a public newspaper published in the city of Saginaw, with general circulation in Saginaw county, and this notice is an accurate and true copy of this notice as printed in said newspaper, was printed and published in the regular edition and issue of said newspaper on the following date(s):

Saginaw News 05/06/2025

Joe Rosa

Principal Clerk of the Publisher

Sworn to and subscribed before me this 07th day of May 2025

Russell Mackowski



Notary Public

Public Notice
WHEREAS, the Board of
Commissioners of
Saginav County,
Michigan, at a regular
meeting the 17th day of
June 2025, in room 200 in
the courthouse, City of
Saginaw, 111 South
Michigan, will duly
consider Petitions
submitted by the Village
of Reese to milarge the
Village boundaries to
include the following
described premises:

product the following described premises:

Property # 06-12-6-12-1004-003 to be assigned, known as new lot just south of 1660 S. Reese Rd. Reese, M. Legal description; A parcel of land situated in the Southeast 1/4 of the Northeast 1/4 of Section 12. Town 12 North, Range 6 East, Blumfield Township, Saginaw County Michigan described as: Beginning at point on the East ine of Section 12 that is North 00 degrees 13 *46" West, 204.25 feet from the East 1/4 corner; thence South 89 degrees 58"58" West, 344.81 feet, thence North 00 degrees 13"46" West, 244.81 feet to the East section line; thence North 00 degrees 13"46" East, 160 feet along the East section line; thence South 00 degrees 13"46" East, 160 feet along the East section line; thence South 00 degrees 13"46" East, 160 feet along the East section line; thence South 00 degrees 13"46" East, 160 feet along from 127 acres and subject to the right-of-way for North Roese Road over the East 33 feet thereof. This has been split from parcel06-12-6-12-1004-002 owner Treaver Gruber.

Property # 06-12-6-13-1017-000, known as 2032 S. Reese Rd, Reese, Mil., owner Kelly Bull description. 5 66 FT OF N 376 FT OF E 182 FT OF NE L/4 - 28 ACRE SEC 13 TIZN R6E

Property # 06-12-6-13-1028-000, known as 2038 S. Rease Rd. Reese, Mi. owner Janelle Hudson. Legal description; S 84 FT OF N 460 FT OF E 182 FT OF NE 1/4 OF NE 1/4 ALSO S 33 FT OF N 493 FT OF W 50 FT OF E 182 FT 0.43 ACRE SEC 13 T12N R6E

Property # 06-12-6-13-1034-000, known as 2070 S. Reese Rd. Reese, Mi. owner Louise Hunt Logal description: S 99 FT OF N 831 FT OF E 182 FT OF NE 1/4 OF NE 1/4 AND ALT W 50 FT OF THE E 182 FT W 50 FT OF THE E 182 FT 0.35 ACRE SEC 13 T12N R6E



Online Notary Public. This notarial act involved the use of online audio/video communication technology. Notarization facilitated by SIGNiX®

Submitted for publication and posting 5/1/2025 Thomas Raymond CPM Village Manager/Zoning Official

Official Village of Reese 2073 Gates St. Reese, Ml. 48757



6-17-9

SAGINAW COUNTY BOC MAY 2'25 AN11:24

May 1, 2025

The Honorable Jack Tany Chairman Saginaw County Board of Commissioners Room 200 111 South, Michigan Saginaw, Michigan 48602

Dear Mr. Tany

Enclosed is a petition from the Reese Village Council to the Board of Commissioners, Saginaw County for the annexation of property owned by Kelly Bull, located in Blumfield Township, Saginaw County, Michigan; subject to existing highway rights and easements of record.

Please insert this petition on the agenda for this 17th. day of June, 2025 meeting of the Board of Commissioners.

Also, please advise should additional information be required.

Thank you,

Ray Mod

Thomas Raymond Village Manager

PETITION Village of Reese

The Village Council of the Village of Reese, Tuscola County, Michigan having theretofore adopted a resolution determining the desirability of annexing to the Village of Reese, Tuscola County, Michigan, all of the following described lands located in the Township of Blumfield to wit:

Property # 06-12-6-13-1017-000, known as 2032 Reese Rd. Reese Mi., Legal description: S 66 FT OF N 376 FT OF E 182 FT OF NE 1/4 -- .28 ACRE SEC 13 T12N R6E

Pursuant to Section 6, Chapter 14, Act 3 of 1895 of the Public Acts of the State of Michigan (MCL 74.6; MSA 5.1470) does hereby petition the Honorable Board of Commissioners, Saginaw County, Michigan, to order the said annexation in accordance with said resolution and this petition. A copy of said resolution is hereby attached and made a part hereof.

The reasons for the annexation are fully set forth in the said resolution of the Village Council of the Village of Reese, Tuscola County, Michigan, attached hereto; said annexation is considered to be in the best interests of the Village residents.

Petitioner therefore prays that the Board of Commissioners set a date for the hearing of the petition and that on the date of the hearing of said petition, said Board of Commissioners order and determine that said annexation, proposed herein, be approved and that the lands above described be annexed and thereafter be incorporated within the corporate limits of said Village of Reese, Tuscola County, Michigan.

Signed at Reese, Michigan this 30 Th day of Afril 20 25.

VILLAGE COUNCIL OF THE VILLAGE OF REESE

Paul C. Bead Village President Village President

Village Clerk

Village Clerk

Please publish the following public notice in your publication this 1st, day of May, 2025 or shortly thereafter within 7 days and. Also provide us with proof of Publication..

NOTICE OF HEARING OF THE PETITION OF THE VILLAGE OF REESE TO ANNEX CERTAIN TERRIOTRY TO THE VILLAGE OF REESE

TO WHOM IT MAY CONCERN:

NOTICE IS HEREBY GIVEN that the Village Council of the Village of Reese, Tuscola County, Michigan, has petitioned the Blumfield Township Board to annex to the Village of Reese, Tuscola County, Michigan the following described lands located in the Township of Blumfield, Saginaw County, Michigan:

Property # 06-12-6-13-1017-000 known as 2032 S. Reese Rd. Reese, MI., Legal description:

S 66 FT OF N 376 FT OF E 182 FT OF NE 1/4 -- .28 ACRE SEC 13 T12N R6E

This notice shall be posted in said Village of Reese in the manner prescribed by law.

The hearing on said petition will be a public hearing and all persons for or against said proposed annexation may be heard. The hearing will be held in the Saginaw County Commissioners Room 200 in the Courthouse, in the City of Saginaw, 111 South Michigan on the 17th. of June, 2025 during the course of the regularly scheduled Commissioners' meeting for the County of Saginaw

Dated: 1st.day of May, 2025.

Thomas Raymond

Village Manager Village of Reese

Tuscola, County

RESOLUTION AND ORDER APPROVING ENLARGEMENT OF BOUNDARIES OF THE VILLAGE OF REESE, TUSCOLA COUNTY, MICHIGAN

WHEREAS, the Board of Commissioners of meeting held this17th_ day ofJune	
Petition submitted by the Village of R include the following described premisknown as 2032 S. Reese Rd. Reese, MI. Legal description;	eese to enlarge the Village boundaries to ises: Property # 06-12-6-13-1017-000,
S 66 FT OF N 376 FT OF E 182 FT OF NE 1/4	128 ACRE SEC 13 T12N R6E
AND WHEREAS, Notice of Presentation of s Commissioners was duly posted, and proof t June 17th, 2025 and notice thereof duly post City of Saginaw located at 111 South Michig thereon was held this <u>17th</u> day of <u>Jun</u>	thereof submitted for a hearing to be held on ted at the Commissioners, Room 200 in the an, and an opportunity for public hearing
NOW, THEREFORE, BE IT RESOLVED AN Commissioners of Saginaw County, Michiga enlarge the Village boundaries by including thereby approved and granted, and that the phenceforth be included within the corporate I that the County Clerk is hereby directed to expensioners' records and to transmit a ceand to the Village Clerk of Reese.	n, that the Petition of the Village of Reese to he above-described premises therein is premises described in said petition shall imits of the Village of Reese, and further enter a copy of this order upon the Board of
On motion of	
Seconded by Order was adopted by the following roll call:	, the above and foregoing Resolution and
Those voting "Yes "were:Those voting "No" were:	
	an of the Saginaw County Board of Commissioners
I hereby certify that the above is a true copy Commissioners of Saginaw County at a reguday of20 at Saginaw	lar meeting held this
	Clerk of the Saginaw County
	Board of Commissioners

Resolution # 24-25-03

Village of Reese

Whereas, it is to the mutual advantage and benefit of the people in the Village of Reese to promote expansion of residential housing in the Village.

And. Whereas the existing house located on property ID# 06-12-6-13-1017-000 known as 2032 S Reese RD. Reese lying outside the Village limits located in Blumfield Township, Saginaw County

Now, Therefore, Be it Resolved by the Village Council of the Village of Reese at a regular meeting as follows:

- 1. That the Village Council of the Village of Reese, Tuscola County, Michigan Petitions the Board of Commissioners of the County of Saginaw to annex to the Village of Reese the following described land: Property # 06-12-6-13-1017-000, Legal description S 66 FT OF N 376 FT OF E 182 FT OF NE 1/4 .28 ACRE SEC 13 T12N R6E.
- 2. That the President and Clerk of the Village of Reese are authorized to sign a petition directed to the Board of Commissioners of Saginaw County and to attach a copy of this resolution to the petition, said petition requesting that the Board of Commissioners hold a hearing and take action on the petition as prayed for in the petition.

Seconded by M. Boury

Yeas (0)

Nays___

I hereby certify that the above is a true copy of the resolution passed at a meeting of the Village Council of the Village of Reese held in the Village of Reese, Tuscola County, Michigan October 14, 2024.

Village Clerk date 10,14,20,24

September 3, 2024

Dear Reese Township,

My name is Kelly Bull and I live at 2032 South Reese Road. I have had my septic examined by Steve DuRussel and Trish Septic. They have both said that the septic for my house is no longer functioning and I need to do something about it. I am requesting an annex into the Reese city sewer. I have a basement with a Be Dry system and a septic pump. If you have any questions, I can be reached at 989-233-0974. Thank you for your consideration.

Sincerely, Kelly Bull

Kelly Bull Blumfield twf. Saginaw County

Property # 06-11-6-13-1017-000

566FT OF N 376 PT OF B 182 FTOF NE 1/4-. 28 ACRB SEC 13 TIAN R 6E





Saginaw News

AD#: 0010990855

State of Ohio,) ss

County of Cuyahoga)

Joe Rosa being duly sworn, deposes that he/she is principal clerk of MLive Media Group; that Saginaw News is a public newspaper published in the city of Saginaw, with general circulation in Saginaw county, and this notice is an accurate and true copy of this notice as printed in said newspaper, was printed and published in the regular edition and issue of said newspaper on the following date(s):

Saginaw News 05/06/2025

Joe Rosa sille

Principal Clerk of the Publisher

Sworn to and subscribed before me this 07th day of May 2025

Russell Mackowski



Notary Public


Public Notice
WHEREAS, the Board of
Commissioners of
Saginaw County,
Michigan, at a regular
meeting the 17th day of
June 2025, in room 200 in
the courthouse, City of
Saginaw, 111 South
Michigan, will duly
consider Petitions
submitted by the Village
of Reese to milarge the
Village boundaries to
include the following
described premises:

property # 06-12-6-12-1004003 to be assigned, known as new lot just south of 1660 S. Reese Rd. Reese, MI. Legal description: A parcel of land situated in the Southeast 1/4 of the Northeast 1/4 of the Northeast 1/4 of the Northeast 1/4 of the Northeast 1/4 of the Section 12. Town 12 Morth, Range 6 East, Blumfield Township, Saginaw Gounty Michigan described as: Beginning at point on the East line of Section 12 that is North 00 degrees 13*46*West, 204.25 freet from the East 1/4 corner; thence South 89 degrees 58*58* Wast, 344.81 freet, thence North 00 degrees 13*46* East, 140.1 freet to the East section line; thence North 00 degrees 13*46* East, 140.1 freet to the East section line; thence South 00 degrees 13*46* East, 160 freet along the East section line; thence South 00 degrees 13*46* East, 160 freet along the East section line; thence South 00 degrees 13*46* East, 160 freet along the East section line; thence South 00 degrees 13*46* East, 160 freet along free East 18* Eaction line; thence South 00 degrees 13*46* East, 160 freet along free East 18* East 140.0 freet East 18* East 140.0 fre

Property # 06-12-6-13-1017-000, known as 2032 S. Reese Rd. Reese, Mi., owner Kelly Bull Legal description. S 66 FT OF N 376 FT OF E 182 FT OF NE 1/4--.28 ACRE SEC 13 T12N R6E

Property # 06-12-6-13-1028-000 known as 2038 S. Reese Rd. Reese, Ml. owner Janelle Hudson. Legal description; S 84 FT OF N 460 FT OF E 182 FT OF NE J/4 OF NE J/4 ALSO S 33 FT OF N 493 FT OF W 50 FT OF E 182 FT 0.43 ACRE SEC 13 T12N R6E

Property # 06-12-6-13-1034000, known as 2070 S. Reese
Rd. Reese, Ml. owner Louise
Hunt
Legal description: S 99 FT OF
N 831 FT OF E 182 FT OF NE
1/4 OF NE 1/4 AND ALSO
THE S 33 FT OF N 732 FT OF
W 50 FT OF THE E 182 FT
0.35 ACRE SEC 13 T12N R6E



Online Notary Public. This notarial act involved the use of online audio/video communication technology. Notarization facilitated by SIGNiX®

Submitted for publication and posting 5/1/2025 Thomas Raymond CPM Village Manager/Zoning Official

Official Village of Reese 2073 Gates St. Reese, Ml. 48757



6-17-10

SAGINAW COUNTY BUC MAY 2'25 AM11:25

May 1, 2025

The Honorable Jack Tany Chairman Saginaw County Board of Commissioners Room 200 111 South, Michigan Saginaw, Michigan 48602

Dear Mr. Tany

Enclosed is a petition from the Reese Village Council to the Board of Commissioners, Saginaw County for the annexation of property owned by Janelle Hudson (former Janelle Balogh), located in Blumfield Township, Saginaw County, Michigan; subject to existing highway rights and easements of record.

Please insert this petition on the agenda for this 17th. day of June, 2025 meeting of the Board of Commissioners.

Also, please advise should additional information be required.

Thank you, John Ray mill

Thomas Raymond Village Manager

PETITION Village of Reese

The Village Council of the Village of Reese, Tuscola County, Michigan having theretofore adopted a resolution determining the desirability of annexing to the Village of Reese, Tuscola County, Michigan, all of the following described lands located in the Township of Blumfield to wit:

Property # 06-12-6-13-1028-000, known as 2038 S Reese Rd. Reese Mi., Legal description, S 84 FT OF N 460 FT OF E 182 FT OF NE 1/4 OF NE 1/4 ALSO S 33 FT OF N 493 FT OF W 50 FT OF E 182 FT 0.43 ACRE SEC 13 T12N R6E

Pursuant to Section 6, Chapter 14, Act 3 of 1895 of the Public Acts of the State of Michigan (MCL 74.6; MSA 5.1470) does hereby petition the Honorable Board of Commissioners, Saginaw County, Michigan, to order the said annexation in accordance with said resolution and this petition. A copy of said resolution is hereby attached and made a part hereof.

The reasons for the annexation are fully set forth in the said resolution of the Village Council of the Village of Reese, Tuscola County, Michigan, attached hereto; said annexation is considered to be in the best interests of the Village residents.

Petitioner therefore prays that the Board of Commissioners set a date for the hearing of the petition and that on the date of the hearing of said petition, said Board of Commissioners order and determine that said annexation, proposed herein, be approved and that the lands above described be annexed and thereafter be incorporated within the corporate limits of said Village of Reese, Tuscola County, Michigan.

Signed at Reese, Michigan this 30^{+1} day of A^{-1} 20 25.

VILLAGE COUNCIL OF THE VILLAGE OF REESE

Village President

illage Clerk

Please publish the following public notice in your publication this 1st, day of May, 2025 or shortly thereafter within 7 days and. Also provide us with proof of Publication..

NOTICE OF HEARING OF THE PETITION OF THE VILLAGE OF REESE TO ANNEX CERTAIN TERRIOTRY TO THE VILLAGE OF REESE

TO WHOM IT MAY CONCERN:

NOTICE IS HEREBY GIVEN that the Village Council of the Village of Reese, Tuscola County, Michigan, has petitioned the Blumfield Township Board to annex to the Village of Reese, Tuscola County, Michigan the following described lands located in the Township of Blumfield, Saginaw County, Michigan:

Property # 06-12-6-13-1028-000 known as 2038 S. Reese Rd. Reese, MI., Legal description, S 84 FT OF N 460 FT OF E 182 FT OF NE 1/4 OF NE 1/4 ALSO S 33 FT OF N 493 FT OF W 50 FT OF E 182 FT 0.43 ACRE SEC 13 T12N R6E

This notice shall be posted in said Village of Reese in the manner prescribed by law.

The hearing on said petition will be a public hearing and all persons for or against said proposed annexation may be heard. The hearing will be held in the Saginaw County Commissioners Room 200 in the Courthouse, in the City of Saginaw, 111 South Michigan on the 17th. of June, 2025 during the course of the regularly scheduled Commissioners' meeting for the County of Saginaw

Dated: 1st. day of May, 2025.

Thomas Raymond Village Manager Village of Reese Tuscola, County

RESOLUTION AND ORDER APPROVING ENLARGEMENT OF BOUNDARIES OF THE VILLAGE OF REESE, TUSCOLA COUNTY, MICHIGAN

WHEREAS, the Board of Commissioners of Saginaw County, Michigan, at a regular meeting held this17th_ day ofJune, 20_25, has duly considered a
Petition submitted by the Village of Reese to enlarge the Village boundaries to include the following described premises: Property # 06-12-6-13-1028-000, known as 2038 S. Reese Rd. Reese, MI. Legal description, S 84 FT OF N 460 FT OF E 182 FT OF NE 1/4 OF NE 1/4 ALSO S 33 FT OF N 493 FT OF W 50 FT OF E 182 FT 0.43 ACRE SEC 13 T12N R6E
 AND WHEREAS, Notice of Presentation of said Petition to the Saginaw County Board of Commissioners was duly posted, and proof thereof submitted for a hearing to be held on June 17th, 2025 and notice thereof duly posted at the Commissioners, Room 200 in the City of Saginaw located at 111 South Michigan, and an opportunity for public hearing thereon was held this 17th day of June , 2025
NOW, THEREFORE, BE IT RESOLVED AND ORDERED by the Board of Commissioners of Saginaw County, Michigan, that the Petition of the Village of Reese to enlarge the Village boundaries by including the above-described premises therein is hereby approved and granted, and that the premises described in said petition shall henceforth be included within the corporate limits of the Village of Reese, and further that the County Clerk is hereby directed to enter a copy of this order upon the Board of Commissioners' records and to transmit a certified copy thereof to the Secretary of State and to the Village Clerk of Reese.
On motion of, the above and foregoing Resolution and Order was adopted by the following roll call:
Those voting "Yes "were:
Chairman of the Saginaw County Board of Commissioners
I hereby certify that the above is a true copy of the Resolution adopted by the Board of Commissioners of Saginaw County at a regular meeting held thisday of20 at Saginaw, Michigan.
Clerk of the Saginaw County

Resolution # 24-25-01

Village of Reese

Whereas, it is to the mutual advantage and benefit of the people in the Village of Reese to promote expansion of residential housing in the Village and where our ordinance does not allow Village sewer to extend to a residence without being in the Village limits.

And. Whereas, the existing house located on property ID# 06-12-6-13-1028-000 knows as 2038 S. Reese Rd. currently has a Village sewer connection and lies outside the Village limits therefore it is required to be in the Village limits.

Now, Therefore, Be It Resolved by the Village Council of the Village of Reese at a regular meeting as follows:

- That the Village Council of the Village of Reese, Tuscola County, Michigan Petitions the Board of Commissioners of the County of Saginaw to annex to the Village of Reese the following described land: Residential home located at 2038 S Reese Rd, Reese, MI. 48757, Parcel #06-12-6-13-1028-000. S 84 FT OF N 460 FT OF E 182 FT OF NE 1/4 OF NE 1/4 ALSO S 33 FT OF N 493 FT OF W 50 FT OF E 182 FT 0.43 ACRE SEC 13 T12N R6E
- 2. That the President and Clerk of the Village of Reese are authorized to sign a petition directed to the Board of Commissioners of Saginaw County and to attach a copy of this resolution to the petition, said petition requesting that the Board of Commissioners hold a hearing and take action on the petition as prayed for in the petition.

Moved by Squaralce
Seconded by P. Bouvy
Yeas Co
Nays D

I hereby certify that the above is a true copy of the resolution passed at a meeting of the Village Council of the Village of Reese held in the Village of Reese, Tuscola County, Michigan August 12, 2024.

Village Clerk date 8/12,2084

7/30/2024

To whom it May Concorn:

Village of Reese)

If am asking to be annelsed

that the village so al can

the into cety securin


considered soft have an

System failed cand wer

have skywege to sow

Thank you Aledon Aganello Hudberr 2038 S. Reese RJ Reese HI 48757 1989) 737-9199

Property # 06-12-6-13-1028-000







AD#: 0010990855

State of Ohio,) ss

County of Cuyahoga)

Joe Rosa being duly sworn, deposes that he/she is principal clerk of MLive Media Group; that Saginaw News is a public newspaper published in the city of Saginaw, with general circulation in Saginaw county, and this notice is an accurate and true copy of this notice as printed in said newspaper, was printed and published in the regular edition and issue of said newspaper on the following date(s):

Saginaw News 05/06/2025

Joe Rosa SILIE

Principal Clerk of the Publisher

Sworn to and subscribed before me this 07th day of May 2025

Russell Mackowski



Notary Public

Public Notice
WHEREAS, the Board of
Commissioners of
Saginaw County,
Michigan, at a regular
meeting the 17th day of
June 2025, in room 200 in
the courthouse, Chy of
Saginaw, 111 South
Michigan, will duly
consider Petitions
submitted by the Village
of Reese to milarge the
Village boundaries to
Include the following
described premises:

Submitted for publication and posting 5/1/2025 Thomas Raymond CPM Village Manager/Zoning Official Village of Reese 2073 Gates St. Reese, MI. 48757


gicuge tue rollowing described pramises:

Property # 06-12-6-12-1004003 to be assigned, known as new lot just south of 1660 S. Reese Rd. Reese, MI. Legal description; A parcel of land situated in the Southeast 1/4 of Section 12, Town 12 North, Range 6 East, Blumfield Township, Saginaw County Michigan described as: Beginning at a point on the East line of Section 12 that is North 00 degrees 13'46' West, 304-25 feet from the East 1/4 corner; thence South 89 degrees 58'58" West, 344.81 feet; thence North 00 degrees 13'46' West, 160 feet parallel with the East section line; thence South 90 degrees 13'46' East, 160 feet along the East section set thence North 90 degrees 13'46' East, 160 feet along the East section line to the point of beginning. Containing 1.27 acres and subject to the right-of-way for North Reese Road over the East 35 feet thereof. This has been split from parcel06-12-6-12-1004-002 owner Treaver Gruber.

Property # 06-12-6-13-1017-000, known as 2032 S. Reese Rd. Reese, Mi., owner Kelly Bull Legal description. S 66 FT OF N 376 FT OF E 182 FT OF NE 1/4--. 28 ACRE SEC 13 T12N R6E

Property # 06-12-6-13-1028-000, known as 2038 S. Reese Rd. Reese, Ml. owner Janelle Hudson. Legal description; S 84 FT OF N 480 FT OF E 182 FT OF NE 1/4 OF NE 1/4 ALSO S 38 FT OF N 493 FT OF W 50 FT OF E 182 FT 0.43 ACRE SEC 13 T12N R6E

Property # 06-12-6-13-1034000, known as 2070 S. ReesRd. Reese, Mi. owner Louise
Hunt
Legal description: S 99 FT OF
N 831 FT OF E 182 FT OF NE
1/4 OF NE 1/4 AND ALSO
THE S 33 FT OF N 732 FT OF
W 50 FT OF THE E 182 FT
0.35 ACRE SEC 13 T12N R6E



Online Notary Public. This notarial act involved the use of online audio/video communication technology. Notarization facilitated by SIGNIX®



May 1, 2025

The Honorable Jack Tany Chairman Saginaw County Board of Commissioners Room 200 111 South, Michigan Saginaw, Michigan 48602

6-17-11 SAGINAW COUNTY BOC MAY 2'25 ANT 1:25

Dear Mr. Tany

Enclosed is a petition from the Reese Village Council to the Board of Commissioners, Saginaw County for the annexation of property owned by Louise Hunt, located in Blumfield Township, Saginaw County, Michigan; subject to existing highway rights and easements of record.

Please insert this petition on the agenda for this 17th. day of June, 2025 meeting of the Board of Commissioners.

Also, please advise should additional information be required.

Thank you, Thom Ray und

Thomas Raymond Village Manager

PETITION Village of Reese

The Village Council of the Village of Reese, Tuscola County, Michigan having theretofore adopted a resolution determining the desirability of annexing to the Village of Reese, Tuscola County, Michigan, all of the following described lands located in the Township of Blumfield to wit:

Property # 06-12-6-13-1034-000, known as 2070 S Reese Rd. Reese Mi., Legal description: S 99 FT OF N 831 FT OF E 182 FT OF NE 1/4 OF NE 1/4 AND ALSO THE S 33 FT OF N 732 FT OF W 50 FT OF THE E 182 FT 0.35 ACRE SEC 13 T12N R6E

Pursuant to Section 6, Chapter 14, Act 3 of 1895 of the Public Acts of the State of Michigan (MCL 74.6; MSA 5.1470) does hereby petition the Honorable Board of Commissioners, Saginaw County, Michigan, to order the said annexation in accordance with said resolution and this petition. A copy of said resolution is hereby attached and made a part hereof.

The reasons for the annexation are fully set forth in the said resolution of the Village Council of the Village of Reese, Tuscola County, Michigan, attached hereto; said annexation is considered to be in the best interests of the Village residents.

Petitioner therefore prays that the Board of Commissioners set a date for the hearing of the petition and that on the date of the hearing of said petition, said Board of Commissioners order and determine that said annexation, proposed herein, be approved and that the lands above described be annexed and thereafter be incorporated within the corporate limits of said Village of Reese, Tuscola County, Michigan.

Signed at Reese, Michigan this 30 th day of APril 20 25.

VILLAGE COUNCIL OF THE VILLAGE OF REESE

Village Clerk

Please publish the following public notice in your publication this 1st, day of May, 2025 or shortly thereafter within 7 days and. Also provide us with proof of Publication..

NOTICE OF HEARING OF THE PETITION OF THE VILLAGE OF REESE TO ANNEX CERTAIN TERRIOTRY TO THE VILLAGE OF REESE

TO WHOM IT MAY CONCERN:

NOTICE IS HEREBY GIVEN that the Village Council of the Village of Reese, Tuscola County, Michigan, has petitioned the Blumfield Township Board to annex to the Village of Reese, Tuscola County, Michigan the following described lands located in the Township of Blumfield, Saginaw County, Michigan:

Property # 06-12-6-13-1034-000 known as 2070 S. Reese Rd. Reese, MI., Legal description, S 99 FT OF N 831 FT OF E 182 FT OF NE 1/4 OF NE 1/4 AND ALSO THE S 33 FT OF N 732 FT OF W 50 FT OF THE E 182 FT 0.35 ACRE SEC 13 T12N R6E

This notice shall be posted in said Village of Reese in the manner prescribed by law.

The hearing on said petition will be a public hearing and all persons for or against said proposed annexation may be heard. The hearing will be held in the Saginaw County Commissioners Room 200 in the Courthouse, in the City of Saginaw, 111 South Michigan on the 17th. of June, 2025 during the course of the regularly scheduled Commissioners' meeting for the County of Saginaw

Dated: 1st.day of May, 2025.

Thomas Raymond Village Manager Village of Reese Tuscola, County

RESOLUTION AND ORDER APPROVING ENLARGEMENT OF BOUNDARIES OF THE VILLAGE OF REESE, TUSCOLA COUNTY, MICHIGAN

WHEREAS, the Board of Commissioners of Saginaw County, Michigan, at a regular

meeting held this <u>17th</u> day of <u>Jun</u>	ne, 20_25, has duly considered a
include the following described pren as 2070 S. Reese Rd. Reese, Ml. Legal description; S 99 FT OF N 831 F	Reese to enlarge the Village boundaries to mises: Property # 06-12-6-13-1034-000, known FT OF E 182 FT OF NE 1/4 OF NE 1/4 AND W 50 FT OF THE E 182 FT 0.35 ACRE SEC 13
Board of Commissioners was duly phearing to be held on June 17th, 20	
enlarge the Village boundaries by including hereby approved and granted, and that the henceforth be included within the corporate that the County Clerk is hereby directed to	an, that the Petition of the Village of Reese to the above-described premises therein is premises described in said petition shall
On motion of Seconded by Order was adopted by the following roll call	_, the above and foregoing Resolution and
Those voting "Yes "were:Those voting "No" were:	
Chairm	nan of the Saginaw County Board of Commissioners
I hereby certify that the above is a true copy of the Resolution adopted by the Board of Commissioners of Saginaw County at a regular meeting held thisday of20 at Saginaw, Michigan.	
	Clerk of the Saginaw County Board of Commissioners

Resolution # 23-24-09

Village of Reese

Whereas, it is to the mutual advantage and benefit of the people in the Village of Reese to promote expansion of residential housing in the Village and where our ordinance does not allow Village sewer to extend to a residence without being in the Village limits.

And. Whereas, the existing house located on property ID# 06-12-6-13-1034-000 knows as 2070 S. Reese Rd. currently has a Village sewer connection and lies outside the Village limits therefore it is required to be in the Village limits.

Now, Therefore, Be It Resolved by the Village Council of the Village of Reese at a regular meeting as follows:

- That the Village Council of the Village of Reese, Tuscola County, Michigan Petitions the Board of Commissioners of the County of Saginaw to annex to the Village of Reese the following described land: 2070 S Reese Rd, Reese, MI. 48757, Parcel #06-12-6-13-1034-000, S 99 FT OF N 831 FT OF E 182 FT OF NE 1/4 OF NE 1/4 AND ALSO THE S 33 FT OF N 732 FT OF W 50 FT OF THE E 182 FT 0.35 ACRE SEC 13 T12N R6E
- 2. That the President and Clerk of the Village of Reese are authorized to sign a petition directed to the Board of Commissioners of Saginaw County and to attach a copy of this resolution to the petition, said petition requesting that the Board of Commissioners hold a hearing and take action on the petition as prayed for in the petition.

Moved by Tatoya
Seconded by P. Boury

1

Nays____

I hereby certify that the above is a true copy of the resolution passed at a meeting of the Village Council of the Village of Reese held in the Village of Reese, Tuscola County, Michigan December 11, 2023.

(TRUMANA CONTINA) date 12-11,2023 Village Clerk 07/20/23

Mr. Thomas Raymond

Reese Village Manager

2073 Gates St.

PO Box 369

Reese, Mi 48757

Mr. Raymond, per our discussion on 7/20/23 please allow this letter to serve as our request and confirmation of our intent to Annex into the Village of Reese, the property located at 2070 S Reese Rd, Reese Michigan 48757.

There is currently an urgent need to connect to the Village Sewer system, as the property has a failed septic field. We had included a check with the discussed fees as evidence of our commitment. We wish to thank you and your team at the public works Department specifically Mr. Gene Ellison for his continued assistance in this matter. We hope to bring this to an expedient close.

Should you require any additional information from us or if there are additional considerations to our request, please feel free to call us at 989-482-4771 or send formal correspondence to our mailing address of 7786 W Caro Rd, Reese Michigan 48757. Per our discussion we will proceed with connection to the system as early as next week.

Sincerely,

Shane and Louise Hunt

7/20/23 Louis Hent 7/24/23





Saginaw News

AD#: 0010990855

State of Ohio,) ss

County of Cuyahoga)

Joe Rosa being duly sworn, deposes that he/she is principal clerk of MLive Media Group; that Saginaw News is a public newspaper published in the city of Saginaw, with general circulation in Saginaw county, and this notice is an accurate and true copy of this notice as printed in said newspaper, was printed and published in the regular edition and issue of said newspaper on the following date(s):

Saginaw News 05/06/2025

Joe Rosa signed

Principal Clerk of the Publisher

Sworn to and subscribed before me this 07th day of May 2025

Russell Mackowski



Notary Public

Public Notice
WHEREAS, the Board of
Commissioners of
Saginaw county,
Michigan, at a regular
meeting the 17th day of
June 2025, in room 200 in
the courthouse, City of
Saginaw, 111 South
Michigan, will duly
consider Petitions
submitted by the Village
of Reese to smlarge the
Village boundaries to
include the following
described premises:


Submitted for publication and posting 5/1/2025 Thomas Raymond CPM Village Manager/Zoning Official Village of Reese 2073 Gates St. Reese, Mi. 48757

property # 06-12-6-12-1004003 to be assigned, known as new lot just south of 1660 S. Reese Rd. Reese, MI. Legal description; A parcel of land situated in the Southeast 1/4 of the Northeast 1/4 of Section 12, Town 12 North, Range 6
East, Blumfield Township, Saginaw County Michigan described as: Beginning at a point on the East Ind of Section 12 that is North 00 degrees 13'46"Nest, 304.25 feet from the East 1/4 corner; thence South 89 degrees 58"88" East 344.81 feet; thence North 00 degrees 11'46"Nest, 100 degrees 13'46" Rest, 146.81 feet to the East section line; thence North 00 degrees 13'46" East, 160 feet along the East section line; thence North 00 thence South 00 degrees 13'46" East, 160 feet along the East section line; thence South 00 degrees 13'46" East, 160 feet along the East section line to the point of beginning. Containing 1.27 acres and subject to the right-of-way for North Reese Road over the East 33 feet thereof. This has been split from parcel06-12-6-12-1004-00 owner Treaver Gruber.

Property & 06-12-6-13-1017-000, known as 2032 S. Reese Rd. Reese, Mi., owner Kelly Bull Legal description. S 66 FT OF N 376 FT OF E 182 FT OF NE 1/4--.28 ACRE SEC 13 T12N R6E

Property # 06-12-6-13-1028-000, known as 2038 S. Reese Rd. Reese, Mil. owner Janelle Hudson. Legal description; S 84 FT OF N 400 FT OF E 182 FT OF NE 1/4 OF NE 1/4 ALSO S 33 FT OF N 493 FT OF W 50 FT OF E 182 FT 0.43 ACRE SEC 13 T12N 86F

Property # 06-12-6-13-1034-000, known as 2070 S. Reese Rd, Reese, MI. owner Louise Hunt Legal description: S 99 FT OF N 831 FT OF E 182 FT OF NE 1/4 OF NE 1/4 AND ALSO THE S 33 FT OF N 732 FT OF W 50 FT OF THE E 182 FT 0.35 ACRE SEC 13 T12N R6E



Online Notary Public. This notarial act involved the use of online audio/video communication technology. Notarization facilitated by SIGNiX®



RECEIVE & FILE

SAGINAW COUNTY BOC MAY 6 '25 PM3:37

6-17-12

Saginaw County Board of Commissioners 111 S. Michigan St. Saginaw, MI 48602

Dear Mr. Boyd:

Pursuant to Public Act 33 of 2008, the Michigan Planning Enabling Act, this letter is to notify you that Maple Grove Township, Saginaw County, Michigan, has prepared a draft update to its Master Plan.

The Township is asking for your cooperation and assistance in this review process. Specifically, this letter serves as your required 63-day public input notice. We are exercising the electronic notification allowance. You may find copies of the draft plan, demographic data, and master plan maps here:

https://www.wadetrim.com/planning/MapleGrove-Twp-Draft-MP.pdf

We welcome any inputs and concerns that you may have which would allow us to work more cooperatively with you in land use planning for our region. Such inputs may be shared at the upcoming regular meetings of our Planning Commission, held on the first Wednesday of every other month at 7:00 PM at the Maple Grove Township Senior Center, 4017 Peet Road, Chesaning, Michigan, 48460. Their next meeting is June 4, 2025.

Such inputs may also be shared via United States Postal Service (USPS) to the Township Hall, 17010 Lincoln Road, Chesaning, MI 48460, Attention Scott Wendling - Chairperson, Planning Commission, or by email to smwendling@gmail.com, also to the attention of the Chairperson of the Planning Commission. All notification requirements found within Section 41. (2) have been met. The statutory deadline for responding with comments is July 1, 2025.

The Planning Commission will be holding its required Public Hearing on Wednesday August 13, 2025 at Maple Grove Senior Center, 4017 Peet Road, Chesaning, MI 48460 to accept comments regarding the draft Master Plan.

For further information concerning the Master Plan including upcoming meeting dates and times, please contact Scott Wendling at (989) 845-6155 or smwendling@gmail.com.

Sincerely yours,

Maple Grove Township Clerk

On Behalf of the Maple Grove Township Planning Commission Secretary





Village of Birch Run 12060 Heath Street PO Box 371 Birch Run, Michigan 48415 Ph # (989) 624-5711 Fax # (989) 624-9681

6-17-13

RECEIVE & FILE

SAGINAW COUNTY BOC MAY 29 '25 PM4: 41

May 21, 2025

Mr. Jack Tany, Chair Saginaw County Board of Commissioners 111 South Michigan Saginaw, MI 48602

Re: Village of Birch Run DDA – Informational Meeting Notice

Dear Chairman Tany:

In accordance with Public Act 57 of 2018, the Birch Run Downtown Development Authority (DDA) will be having an informational meeting during its regular DDA meeting on Thursday, June 19, 2025. The meeting will begin at 7:30am. If you have any questions, I may be reached by email at pmoore@villageofbirchrun.com or at the telephone numbers listed above.

Sincerely,

Paul T. Moore, CPM

DDA Director -Village Manager

cc: Lisa Duffett, DDA Secretary-Village Treasurer